v:5 n: 2 December 2023

# Evaluating Street Character Using the 3D Fractal Analysis Method: Lefkoşa

Selim Kartal



Igdir University, Igdir, Turkey (Corresponding Author) Mehmet Inceoglu

Eskisehir Technical University, Eskisehir Turkey

Research Article / Received: September 29th 2023, Revised: October 5th 2023, Accepted: October 6th 2023 Refer: Kartal S., Inceoglu, M., (2023), Evaluating Street Character Using the 3D Fractal Analysis Method: Lefkoşa, Journal of Design Studio, V.5, N.2, pp 207-222.

S. Kartal ORCID 0000-0003-4269-0786 (selmkartal@yahoo.com.tr ), M. Inceoglu ORCID: 0000-0001-5264-8755 (mehmeti@eskisehir.edu.tr)

DOI: 10.46474/jds.1368023 https://doi.org/10.46474/jds.1368023

© JDS

This work is licensed under a Creative Commons Attribution 4.0 International License.



**Abstract:** The aim of this article is to reveal the mathematical dimension behind the complex structure of architectural fabric through a three-dimensional analysis. Given that the architectural character, which has evolved under the influence of various cultures over time, is crucial for urban integrity and sustainability, understanding the mathematical dimension underlying this character is of great importance for new designs and interventions in existing urban fabric. Therefore, streets in the Arabahmet neighbourhood of Lefkoşa Suriçi, which best represents the traditional fabric, were examined using a three-dimensional fractal analysis method. The analyses indicate that, in general, the fractal dimension values of the residential fabric-created streets are above 2.52, demonstrating a high level of character and complexity in these streets. Additionally, the fractal dimension values of these streets are close to each other, supporting the spatial and mass consistency of different streets within the same neighbourhood.

**Keywords:** Cube-counting method, 3D fractal analysis, Fractal dimension, Fractal geometry, Lefkoşa.

#### 1. Introduction

In 1975, the term 'fractal,' derived from the Latin word 'fractus' by Benoît Mandelbrot, typically refers to a geometric object created through an iterative process. Often, the resulting shape can be divided into smaller parts, each resembling the original shape. Fractals possess infinite detail, and some exhibit a self-similar structure at different levels of magnification (Terzidis 2006; 2009). Considering that smooth lines and planes exist only in ideal mathematics, it can be argued that virtually everything in our natural surroundings exhibits a fractal structure. They can be found everywhere, from coastlines to boundaries, clouds to mountains, trees to plants, and even in architecture (Lorenz, 2003).

Urban results from numerous construction consecutive activities individuals and communities over many years (Ben-Hamouche, 2009). Consequently, cities develop complex structures. The complexity of urban structures demonstrates that they are not composed solely of 0, 1, 2, and 3-dimensional objects, but also include objects that need to be expressed with rational numbers. Consequently, it has been observed that urban spaces exhibit fractal properties, especially in spontaneously developing cities, which tend to have high fractal values. Therefore, utilizing fractal dimension analysis to examine cities within the context of the complex structure we inhabit will lead to a better understanding of urban construction (Kaya and Bölen, 2006). This method allows for the mathematical dimension

# Design Studio

v:5 n:2 December 2023

of an existing urban texture to be calculated, and assessments can be made based on the resulting numerical values.

When reviewing research conducted in the field of architecture in the literature, it is evident that fractal dimension analysis has been employed in various contexts, ranging from urban scale to street scale, building scale, and even for design exploration. Since the introduction of fractals by Mandelbrot, numerous researchers have used this method to understand mathematical dimension of built the environment. Prominent studies from these research efforts are summarized below.

Fractal dimension analysis has recently been used in many studies to examine the complex structure of urban textures. In one study, İlhan and Ediz (2019). explored the temporal and spatial development of urban texture through fractal dimension values. This research interprets changes in the physical texture concretely through numerical data. In another study, Kaya and Bölen (2006) compared the complex structures of two spaces with different characters, traditional and modern, using fractal dimension analysis. Additionally, Atak Doğan Çağdaş (2017)investigated fractal dimension calculations based on site plans, street silhouettes, building facades, and details to explore fractal consistency between different scales.

Apart from urban scale studies, fractal dimension analysis has also been used to evaluate different characteristics of street textures. Cooper (2003) analysed the physical characteristics that constitute street silhouettes by considering both the built environment and natural forms, conducting analyses based on horizon lines extracted from photographs. This study demonstrates how to calculate the fractal dimension of street silhouettes. Additionally, Cooper (2005) and Oppong et al. (2017) conducted a study on fractal dimension calculations for street edges, demonstrating how to calculate the fractal dimension for street edges and how to relate the obtained numerical values to the character of a place.

The analysis of architectural scale, initiated by Bovill's (1996) study of Amasya, has subsequently been tested in the plans and elevations of many famous modern architects' residences. Wen and Kao (2005) compared the works of Frank Lloyd Wright, Le Corbusier, and Mies Van Der Rohe from different periods. Ostwald and Vaughan (2008) evaluated Eileen Gray's designs, while Vaughan and Ostwald (2008) conducted an analysis of Kazuyo Sejima's residences. Later, Ostwald et al. (2009) measured and compared the fractal dimension of residential designs by various modern architects, including Le Corbusier, Eileen Gray, Peter Eisenman, and Kazuyo Sejma. These studies compared the complexity levels of both different architectural works and the works of the same architect from different periods.

Fractal analysis studies have also been conducted beyond residential architecture. Ediz and Ostwald (2012) used fractal dimension analysis to examine the complexity of visual layers on the facades of the Süleymaniye Mosque, one of Architect Sinan's works. This study focused on measuring and evaluating the relationship between form, ornamentation, and materials rather than interpreting Sinan's architectural work. A similar study was conducted by Ostwald and Ediz (2015) for the Kılıç Ali Paşa Mosque, following the methodological settings used in their previous study on the Süleymaniye Mosque. They used this approach to test the visual complexity of the structure and compare it to the previously analysed Süleymaniye Mosque. Additionally, Rian et al. (2007) evaluated the visual complexity of the Kandariya Mahadou Temple, Samper and Herrera (2014) analysed French Gothic Cathedrals, Shishin and Ismail (2016) assessed the visual complexity of Poi-Kalyan and Bibi-Khanym Mosques. Furthermore, fractal dimension analysis has been used in the studies of Ediz and Çağdaş (2005) for generating data for a three-dimensional generative system and in the research of Abdelsalam and Ibrahim (2019) for Al-Sultan Hassan Medrese.

Despite the increasing applications of fractal analysis at various scales, it is notable that most of these studies have been limited to two dimensions. While a few three-dimensional fractal analysis studies exist, they remain relatively scarce. Among these studies, Qin et al. (2015) used the three-dimensional boxcounting method to examine the form of a city in two different periods. In a similar study, Liu and Chen (2022) analysed different urban areas in Shenyang, northeast China, using the three-dimensional box-counting method.

Fractal analysis, a frequently used method to emphasize the mathematical dimension behind an architectural structure or texture, is encountering applications at different scales. However, there is a shortage of threedimensional fractal analysis studies in the fields of architecture and planning due to both modelling difficulties in the built environment and the lack of technical tools for analysis. In the reviewed studies, two-dimensional fractal analysis employed remotely sensed imagery or digital maps. In building scale studies, plans, elevations, and sections were used, while urban scale studies utilized the box-counting method based on site plans. In three-dimensional studies, remote sensing was used to extract building forms and heights for analysis. Additionally, the three-dimensional boxcounting method was employed. This study differs from other three-dimensional studies in that it involves detailed modelling of individual architectural structures and street textures and utilizes the cube-counting method for three-dimensional fractal analysis. The developed model can be used as a tool for examining different residential textures in traditional contexts in Lefkosa.

This study is organized into five sections. After the first section, the second section provides information on the relationship between fractal dimension and two-dimensional and three-dimensional fractal analysis. Section 3 introduces the methodology and study area. Section 4 presents findings and discussions, while Section 5 summarizes the study's conclusions.

#### 2. Fractal Dimension

Although fractal structures are often defined by their characteristics such as self-similarity and complexity, most of the time, the only way to describe fractal structures is through fractal dimensions (Lorenz, 2009). Fractal dimension is the dimension of an object that has a non-integer value, unlike integer dimensions, due to the irregularity and level of detail of the object. This value takes on a range between one and two for two-dimensional objects (1<D<2) and a range between two and three for three-dimensional objects (2<D<3) (Rian et. all, 2007) (See Figure 1). In two-dimensional images, this value varies between 1 and 2,

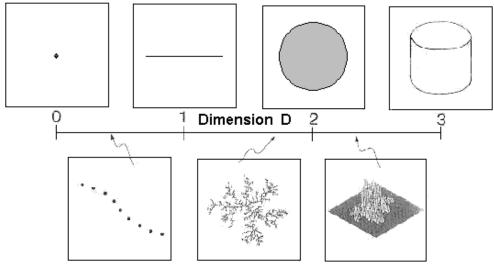


Figure 1: Fractal Dimension Relationship (Batty and Longley, 1994)

### Design Studio

v:5 n:2 December 2023

approaching 1 representing low complexity levels (Shishin and Ismail, 2016), and approaching 2 representing high complexity levels (Vaughan and Ostwald, 2009;2010). In

the case of three-dimensional fractals, as the value approaches 2, it represents low complexity levels, and as it approaches 3, it represents high complexity levels

Table 1: A Comparison of Two-Dimensional and Three-Dimensional Fractal Analysis

	Two-Dimensional Fractal Analysis	Three-Dimensional Fractal Analysis			
Fractal value range	1 <fd<2< td=""><td colspan="4">2<fd<3< td=""></fd<3<></td></fd<2<>	2 <fd<3< td=""></fd<3<>			
Data type	2-dimensional images and drawings	3D model			
Calculation method	By box counting method	By cube counting method			
Scale	From building scale to urban scale	Building and street scale (Under development for larger scales)			
Requirements	Editing and Analysis tool ImageJ Image Acceptable to Jacobs Vb.	Modelling and Analysis tool  blender unity			
Assessment method	Information about the architectural structure or texture is produced through a single facade, silhouette, and site plan.	Information is produced through a three-dimensional scale representation of the architectural structure or texture.			
Information obtained	Limited	Comprehensive			

# 3. Material and Method 3.1.Method

This study presents a quantitative and qualitative approach based on threedimensional fractal analysis, rooted in mathematics, along with a review of the literature pre-analysis in the Furthermore, in the discussion section of the study, an approach transitioning between quantitative and qualitative aspects is employed by associating mathematical data with the physical characteristics of architectural products. Two different software programs were utilized for modelling and analysis. The "Blender" software was used for modelling, while the "Unity" game engine was used for analysis. Within the scope of the study, the houses comprising the street are considered as a whole. In this context, the entire street is modelled and analysed in three dimensions. The flowchart of the 3D fractal analysis process is provided in Figure 2.

The model that conducts three-dimensional fractal analysis of architectural texture within the scope of the study is based on the cube counting method. In the cube counting method, the fractal dimension of the model to be calculated is covered with an initial volume. This initial volume is determined by taking the outermost points of the model in the entire coordinate system as references. Once the initial volume is determined, it is obtained by adding 20% (1/5) of the short edge length to all edges of the model's outer boundaries. After the initial volume is created, the short edge (height) is divided into thirds (1/3) to determine the initial cube size. The division process continues until all volume cubes are covered. After this process is completed, the first cycle becomes ready for calculation. The number of cubes in the lower row of the initial volume (in the x direction) is defined as (1/S1). Then, cubes containing details (NS1) are identified. After this stage, a scaling factor is applied when

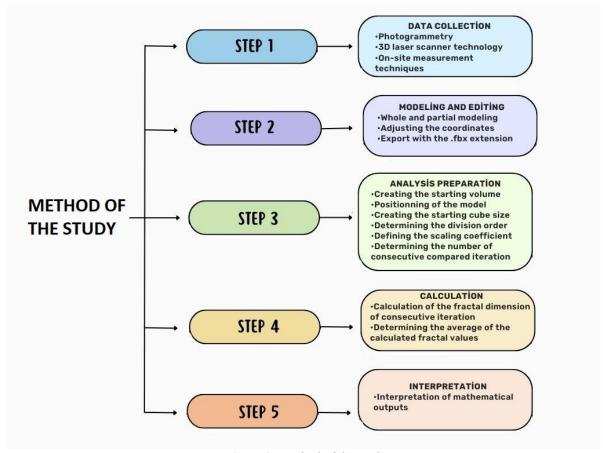


Figure 2: Method of the study

moving on to the next cycle (2:1). With this ratio, when the cube is divided by 2 in the x, y, and z axes, 8 cubes are formed within one unit cube. After the reduction process is completed, the number of cubes (1/S2) and the number of cubes containing details (NS2) are defined.

Finally, the fractal dimension is calculated by comparing the formulas of two consecutive cycles. The average of these calculated fractal dimensions is taken to determine the average fractal dimension for the model (Figure 3). The formula for this calculation is as follows:

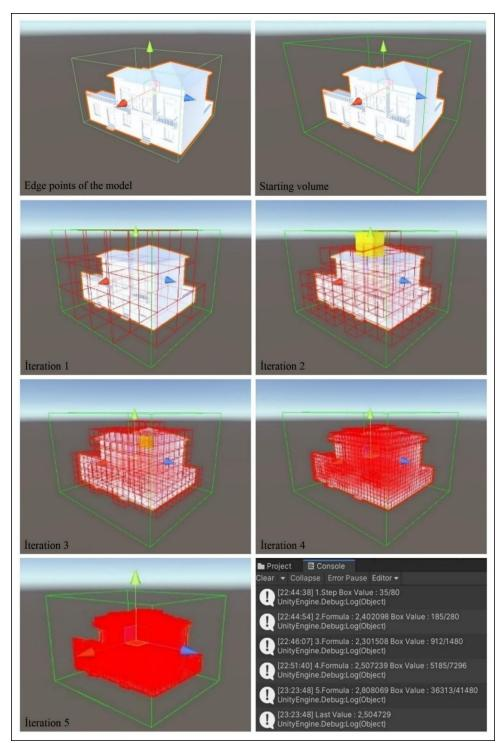


Figure 3: Three-dimensional fractal analysis process (fractal analysis process in Unity program)

$$D = (logN_{s2} - logN_{s1}) / (log1/S_{2-} log1/S_{1})$$
(1)

In this equation;

D: Fractal dimension according to cube counting method

NS1 = Number of cubes containing details in the first iteration

NS2 = Number of cubes containing details in the next iteration

1/S1 = Number of cubes at the base of the volume in the first iteration (in the x direction) 1/S2 = Number of cubes at the base of the volume in the next iteration (in the x direction)

#### 3.1. Material

Lefkoşa, which is a classic example of a city divided in many ways (Bakshi, 2012), has its origins dating back to the Byzantine period. During this period, the coastal cities of the island suffered significant damage due to Arab attacks, and as a result, the capital of that time, Salamis, was greatly affected. It was decided that the coastal cities were inadequately secure,

leading to the relocation of the capital to Lefkoşa, located in the inland areas of the island. From that point onwards, Lefkoşa gained importance and became the capital of the island (Gürkan, 1989; Akçay, 2006). Previously a small town, Lefkoşa (Gürkan, 1989) transformed into a settlement resembling the medieval metropolises of the Western world during the Lusignan period, inhabited by nobles, merchants, and clergy (HadjiChristos, 2005). During the Venetian rule, Lefkoşa, which had expanded significantly (Demi, 1997), had its city walls reconstructed within a 3-mile radius, with St. Sophia Cathedral as the central point, reducing the city's circumference from 9 miles to 3 miles (Gürkan, 1989).

Upon taking control of the island from the Venetians, the Ottomans quickly began to develop and populate the capital, Lefkoşa. New housing was constructed on the vacant land within the city walls to accommodate the increasing population density. During this period, the city started to see the emergence of

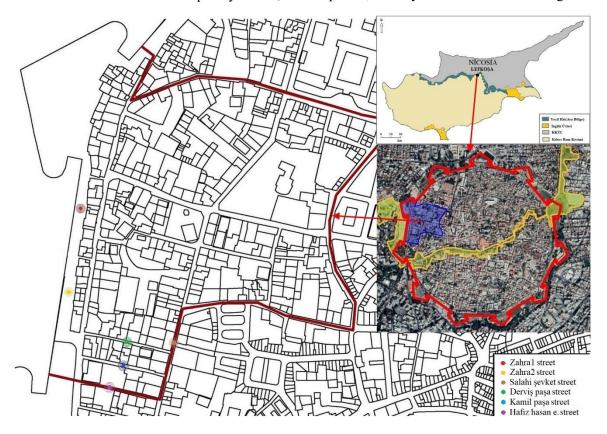


Figure 4: Arabahmet neighbourhood texture and the location of selected streets.

houses with bay windows and attached layouts, narrow winding streets surrounded by residential buildings, and in some places, deadend alleys. With the onset of the British colonial era following the Ottoman rule, administrators encouraged the construction of houses outside the city walls, prompting the population to move beyond the walls. This led to the formation of new residential areas outside the city walls. As a result of these developments, the city began to expand beyond the walls it had been confined within since 1567 (Gürkan, 1989).

In 1960, with the establishment of the Republic of Cyprus, the British colonial era came to an end, and the island gained its independence. Ethnic conflicts between Turkish Cypriots and Greek Cypriots resulted in the division of Lefkoşa in 1963, marked by the Green Line. This Green Line separated the northern and

southern parts of Lefkoşa, spatially restricting the two communities. Just like on the island as a whole, this spatial division that began to take shape in Lefkoşa became permanent in 1974, playing a significant role in the city's current spatial configuration (Gürdallı and Koldaş, 2017).

While new residential areas were emerging outside the walls of Lefkoşa, there was also an acceleration in the demolition of old houses to make way for reinforced concrete structures. As a result of these demolitions, the traditional street layout of Lefkoşa underwent a significant transformation. Many characteristic Lefkoşa houses did not survive the demolitions. However, some neighbourhoods, partly due to their proximity to the green line, escaped destruction. One of complete neighbourhood was Arabahmet. Arabahmet, one of the neighbourhoods that best reflects the

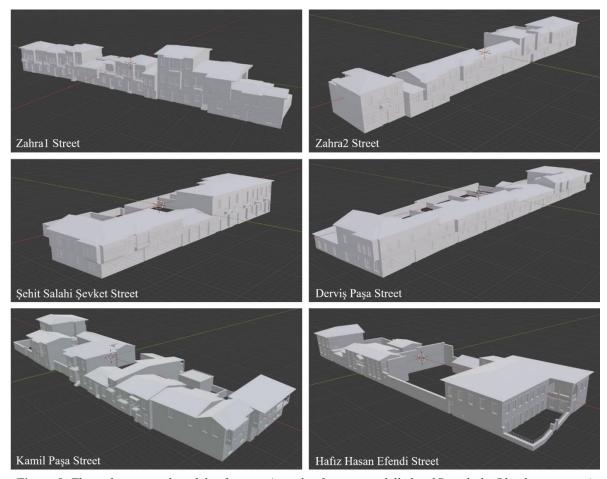


Figure 5: Three-dimensional models of streets (visuals of streets modelled in 3D with the Blender program)

traditional texture of the inner walls of Lefkoşa, was primarily used for residential purposes and featured a dense characteristic housing fabric bearing traces of various cultures. Even today, the neighbourhood, which is home to many historic houses, remains a place where Turkish, Armenian, Latin, and various other ethnic groups have lived together. It is possible to see the historic housing fabric on many streets of Arabahmet neighbourhood. Among these streets, Zahra1, Zahra2, Salahi Şevket, Derviş Paşa, Kâmil Paşa, and Hafız Hasan Efendi Street were selected for three-dimensional fractal analysis (see Figure 5).

#### 4. FINDINGS AND DISCUSSIONS

The streets selected for analysis in the Arabahmet neighbourhood generally consist of two-story houses with courtyards and without courtyards. In addition to two-story houses, there are also a few single-story and three-story houses. Another characteristic of the houses on these streets is their bay windows. The mass movement created by the bay windows spilling onto the street can be observed in many street textures. Furthermore, the positioning of houses lined up side by side along a street, as well as

the balconies and wide eaves that many houses have, contribute to a mass movement that spills onto the street. Thanks to these and many other features, these houses constitute the unique texture of the streets. The row houses on Zahra1 and Zahra2 streets create a visually more complex street texture compared to others. Hafız Hasan Efendi Street, with its larger courtyards, has a sparse texture formed by a small number of houses. In this regard, in the three-dimensional fractal analysis calculation, it is expected that Zahra1 and Zahra2 streets, which have a complex structure, will have a higher fractal dimension compared to other streets, while Hafiz Hasan Efendi Street will have a lower dimension compared to others. Although some streets may exhibit certain differences compared to others, if the analysis results among the existing street textures show proximity, it will prove the spatial and mass consistency as well as continuity of the streets located within the same neighbourhood. The fractal dimension analysis results and graphical distribution of the six street textures created by courtvard and non-courtvard houses in the Arabahmet neighbourhood are provided below (See Figures 6, 7, 8, 9, 10, 11, 12, and Tables 2, 3).

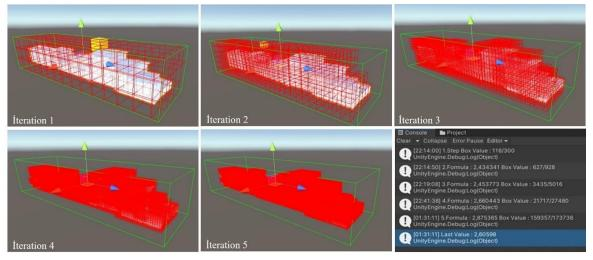


Figure 6: Analysis process of the housing texture on Zahral street

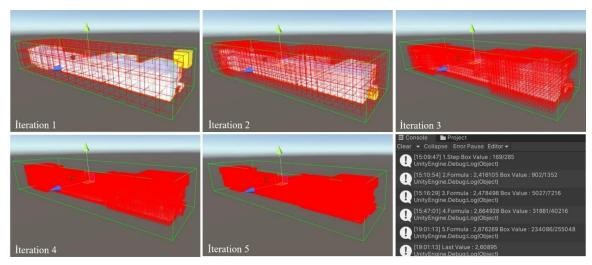


Figure 7: Analysis process of the housing texture on Zahra2 street

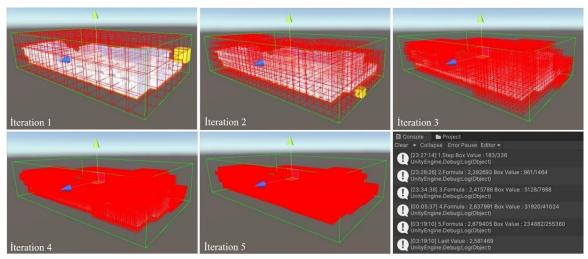


Figure 8: Analysis process of the housing texture in Şehit Salahi Şevket street

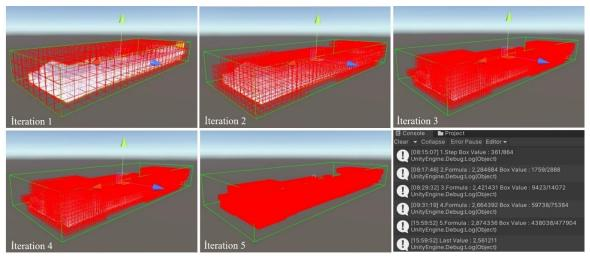


Figure 9: Analysis process of the housing texture on Derviş Paşa Street

# Design Studio

v:5 n:2 December 2023

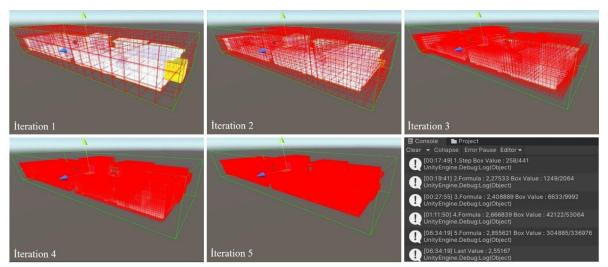


Figure 10: Analysis process of the housing texture on Kamil Pasha Street

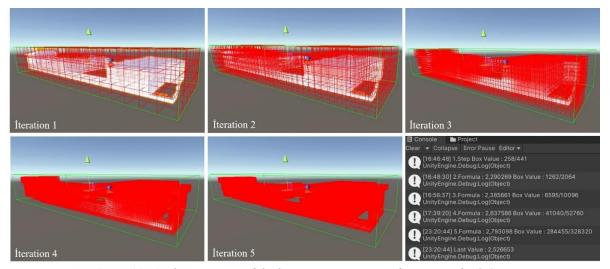


Figure 11: Analysis process of the housing texture on Hafiz Hasan Efendi Street

Table 2: Three-dimensional fractal analysis results of streets.

Street		First	Second	Third	Fourt	Average of
		Iteration	Iteration	Iteration	Iteration	four
						Iteration
Zahra1 Street	Courtyard	2,434341	2,453773	2,660443	2,875365	2,605980
	Without Courtyard	2,408807	2,454739	2,671998	2,878294	2,603459
Zahra2 Street	Courtyard	2,416105	2,478498	2,664928	2,876269	2,608950
	Without Courtyard	2,269402	2,498857	2,691815	2,870593	2,582667
Salahi Şevket Street	Courtyard	2,392693	2,415788	2,637991	2,879405	2,581469
	Without Courtyard	2,448377	2,627051	2,738452	2,905627	2,679877
Derviş Paşa Street	Courtyard	2,284684	2,421431	2,664392	2,874336	2,561211
	Without Courtyard	2,481443	2,506240	2,698071	2,882273	2,642007
Kâmil Paşa Street	Courtyard	2,275330	2,408889	2,666839	2,855621	2,551670
	Without Courtyard	2,263792	2,460923	2,681286	2,870149	2,569037

# Design Studio v:5 n:2 December 2023

 Hafiz Hasan
 Courtyard
 2,290269
 2,385661
 2,637586
 2,793098
 2,526653

 Efendi Street
 Without Courtyard
 2,332382
 2,427597
 2,683604
 2,816236
 2,564955

Table 3.	Fractal	dimension	relationshin	hotwoon stroots

	Zahra1	Zahra2	Salahi Şevket	Derviş Paşa	Kamil Paşa	Hafiz Hasan Efendi	Range/ Gap	%
Street (Courtyard)	2,606	2,609	2,581	2,561	2,552	2,527	0,082	8,2
Street (Without Courtyard)	2,603	2,583	2,680	2,642	2,569	2,565	0,115	11,5
Range/Gap	0,003	0,026	0.099	0,081	0,017	0,038		
%	0,3	2,6	9,9	8,1	1,7	3,8		

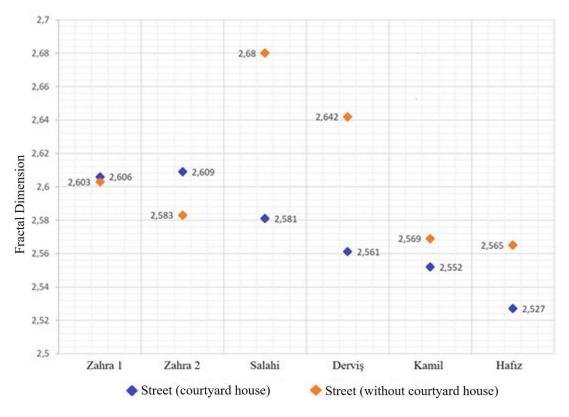


Figure 12: Graph showing the fractal dimension of streets.

# Design Studio

v:5 n:2 December 2023

The fractal values of streets formed by houses with courtyards vary between 2.527 and 2.609 in the analysis of these streets after five cycles. In these street analyses, where the average is calculated after five cycles, Hafiz Hasan Efendi Street has the lowest value, while Zahra2 Street has the highest value. In the analysis of streets formed by houses without courtyards, the lowest value is measured at 2.565 in Hafiz Street, while the highest value is measured at 2.680 in Salahi Şevket Street. In the threedimensional fractal analysis calculations, streets formed by houses with courtyards are ranked from low to high in terms of fractal dimension as follows: Hafız Hasan Efendi, Kâmil Paşa, Derviş Paşa, Salahi Şevket, Zahra1, and Zahra2. Streets formed by houses without courtyards are ranked as follows: Hafiz Hasan Efendi, Kâmil Pasa, Zahra2, Zahra1, Derviş Paşa, and Salahi Şevket.

The street texture created by row houses on Zahra Street visually appears more complex compared to others. The high fractal value calculated on this street actually confirms the expectation that the fractal dimension of the street is higher than other streets. As a result of these analyses, the fractal dimensions of Zahra1 and Zahra2 streets are very close to each other, indicating a strong spatial and mass coherence relationship between the two sections on a single street. In addition, while the fractal dimension increases in other streets in calculations made without courtyards, it decreases in these two streets. In street analyses where houses are evaluated with their courtyards, the 8.2% difference between the highest and lowest fractal values among these six streets indicates the fractal dimension consistency among these streets. In fact, from the results obtained from fractal dimension calculations, it can be inferred that Zahra2 street has a high level of complexity, while Hafiz Hasan Street has a lower level of complexity in streets formed by houses with courtyards.

In the analyses of streets formed by houses with and without courtyards, the smallest difference was obtained in Zahra1 Street. The reason for this is related to the fact that the courtyards of the houses on Zahra1 Street are within the outer boundaries of the corner houses located at both ends of the street, and most of the houses do not have courtyards, and those that do have small courtyards. Despite the increase in the ratio of houses with courtyards in Kâmil, Zahra2, and Hafiz streets, they exhibit a similar fractal value range to Zahra1 street. The streets with the highest range of fractal values are Salahi Şevket and Derviş Paşa Streets. This difference can be related to the extension of courtyard walls from the rear facade of the houses to the outside in these streets. The similarity of analyses in different street textures indicates the similarity in the spatial and mass structure of streets located in the same neighbourhood.

#### 5. Conclusion

The different streets located in the Arabahmet neighbourhood of Nicosia, which has preserved its traditional character within the city walls, were analysed using a three-dimensional fractal analysis method, and interpreted based on mathematical data while maintaining their traditional fabric. The fractal dimension of streets formed by courtvard houses varies between 2.527 and 2.609, while the streets formed by houses without courtyards range from 2.565 to 2.680. It is observed that the fractal dimensions of these streets are very close to each other, indicating a strong degree of consistency in the streets. The degree of closeness between the obtained dimension results demonstrates the continuity of streets located in the same neighbourhood. The fractal dimensions obtained from streetscale analyses actually represent a numerical outcome of the complex fabric formed by housing units coming together over time. In this study, analyses that were previously reduced to two dimensions, such as site plans, floor plans, elevations, and silhouettes, were conducted through a scaled model of architectural fabric.

The developed model in this study was used solely to mathematically evaluate the physical properties of the fabric. The biggest advantage of the model is its ability to analyse the architectural product in a more comprehensive manner as a whole. In two-dimensional analysis studies, the facade facing the street or all facades are separately analysed, and an average

value is attempted to be calculated for a single dwelling. However, in three-dimensional analysis, more features of the building are considered, such as heights, widths, roofs and eaves, if any, bay windows, balconies and consoles, windows and doors, stairs, garden walls, as well as all indentations and projections. Examining the structure with its third-dimensional features as a whole not only allows for a better understanding of its character but also provides more comprehensive information about the building compared to two-dimensional studies. Another advantage of the model is its effectiveness in revealing the mathematical data of the fabric created by each building or building group that makes up the architectural fabric. Therefore, this model provides an opportunity to concretely visualize hidden dimensions and mathematically define architectural products.

With the further development and use of this method on a larger scale, the relationship between different scales can be explored. Furthermore, it can be used to study third-dimensional changes in urban fabric. In addition to these, in urban research, in the initial stages of designing new structures, and in interventions to the existing fabric to ensure the continuity of the urban fabric, this method can be used as a tool to obtain objective data by relevant institutions. In conclusion, it is believed that this developed method will increasingly become widespread and contribute to the literature through three-dimensional analysis.

Note: N/A

Acknowledgment: N/A

**Conflict of Interest:** The authors stated that there are no conflicts of interest regarding the publication of this article.

Ethics Committee Approval: N/A

Author Contributions: The authors confirm sole responsibility for the following: study conception and design, data collection, analysis and interpretation of results, and manuscript preparation. Financial Disclosure: The authors declared that this study has received no financial support.

#### References

Abdelsalam, M., & Ibrahim, M. (2019). Fractal Dimension of Islamic Architecture: the Case of

the Mameluke Madrasas: Al-sultan Hassan Madrasa, *Gazi University Journal of Science*, 32(1), 27-37.

Akçay, A.Ö. (2006). Mimari Kimlik Değişimini Etkileyen Faktörler Üzerine Bir Araştırma Kıbrıs-Lefkoşa Örneği, PhD Thesis, Yıldız Technical University, İstanbul.

Atak Doğan, Ö. & Çağdaş, G. (2017). Karmaşık Kentsel Oluşumları Anlamada Fraktaller: Germir, *Erciyes Üniversitesi Sosyal Bilimler Enstitüsü Dergisi*, 31(43), 25-44.

Bakshi, A. (2012). A Shell of Memory: The Cyprus Conflict and Nicosia's Walled City. *Memory Studies*. 5(4), 479-496.

Batty, M., & Longley, P. (1994). Fractal Cities: A Geometry of Form and Function, Academic Press, San Diego, CA and London.

Ben-Hamouche, M. (2009). Complexity of Urban Fabric in Traditional Muslim Cities: Importing Old Wisdom to Present Cities, *Urban Design International*, 14(1), 22-35.

Bovill, C. (1996). Fractal Geometry in Architecture and Design, Boston: Birkhäuser.

Cooper, J. (2003). Fractal Assessment of Street-level Skylines: A Possible Means of Assessing and Comparing Character, *Urban Morphology*, 7(2), 73–82.

Cooper, J. (2005). Assessing Urban Character: the Use of Fractal Analysis of Street Edges, *Urban Morphology*. 9(2), 95–107.

Demi, D. (1997). The Walled City of Nicosia-Typology Study, Nicosia Master Plan, Nicosia, United Nations Development Programme.

Ediz, Ö., & Çağdaş, G. (2005). Mimari Tasarımda Fraktal Kurguya Dayalı Üretken Bir Yaklaşım, İTÜdergisi/a, Mimarlık, planlama, tasarım, 4(1), 71-83.

Ediz, Ö., & Ostwald, M.J. (2012). The Suleymaniye Mosque: a Computational Fractal Analysis of Visual Complexity and Layering in

- Sinan's Masterwork, ARQ Architectural Research Quarterly, 16(2), 171–182.
- Gürdallı, H., & Koldaş, U. (2017). Kıbrıs Cumhuriyeti'nden Kuzey Kıbrıs Türk Cumhuriyeti'nin İnşasına Giden Süreçte Lefkoşa'da Mekânın ve Mimarinin Siyasi Dönüşümü: 1963-1983, *Journal of History Culture and Art Research*, 6(4), 748-772.
- Gürkan, H. (1989). *Dünkü ve Bugünkü Lefkoşa, Nicosia*: Lefkoşa Belediye Yayınları.
- HadjiChristos, C. (2005). Nicosia: Its Space and its d-visions, Space Syntax Symposium, 2(3).
- İlhan C., & Ediz, Ö. (2019). Kent Dokusu Morfolojik Değişiminin Fraktal Geometri Aracılığıyla Hesaplanması: Bursa Örneği, *Mimarlık ve Yaşam Dergisi*, 4(1), 117-140.
- Kaya, H.S., & Bölen, F. (2006). Kentsel Mekân Organizasyonundaki Farklılıkların Fraktal Analiz Yöntemi ile Değerlendirilmesi, *Journal of istanbul Kültür University*. 4(4), 153-172.
- Liu, S., & Chen, Y. (2022). A Three-Dimensional Box-Counting Method to Study the Fractal Characteristics of Urban Areas in Shenyang, Northeast China, *Buildings*, 12(3), 299.
- Lorenz, W.E. (2003). Fractals and Fractal Architecture, Masters Dissertation, Department of Computer Aided Planning and Architecture, Vienna University of Technology.
- Lorenz, W.E. (2009). Fractal Geometry of Architecture Implementation of the Box-Counting Method in a CAD-Software, Proceedings of eCAADe, 697-704.
- Oppong, R., Marful, A., & Asare, E. (2017). Improving Urban Visibility through Fractal Analysis of street Edges: the Case of John Evans Atta Mills High Street in Accra, Ghana, Frontiers of Architectural Research, 6(2), 248-260

- Ostwald, M.J., & Vaughan, J. (2008). Determining the Fractal Dimension of the Architecture of Eileen Gray, ANZASCA, 9-16.
- Ostwald, M.J., Vaughan, J., & Chalup, S.K. (2009). Data-cluster Analysis of Correlations between Façade Complexity and Orientation in Modernist Architecture, ANZASCA,729-736.
- Ostwald, M.J., & Ediz, Ö. (2015). Measuring Form, Ornament and Materiality in Sinan's Kılıç Ali Paşa Mosque: an Analysis Using Fractal Dimensions, *Nexus Network Journal*, 17(1), 5-22.
- Qin, J., Fang, C., Wang, Y., Li, Q., & Zhang, Y. (2015). A Three Dimensional Box-counting Method for Estimating Fractal Dimension of Urban Form, *Geographical Research*, 34(1), 85-96.
- Rian, I.M., Park, J.H., Ahn, H.U., & Chang, D. (2007). Fractal Geometry as the Synthesis of Hindu Cosmology in Kandariya Mahadev Temple. Khajuraho, *Building and Environment*, 42(12), 4093-4107.
- Samper, A., & Herrera, B. (2014). The Fractal Pattern of the French Gothic Cathedrals, *Nexus Network Journal*, 16(2), 251-271.
- Shishin, M.Y., & Ismail, K.J.A. (2016). A Method of Compositional Fractal Analysis and its Application in Islamic Architectural Ensembles, *International Electronic Journal of Mathematics Education*, 11(5), 1087-1100.
- Terzidis, K. (2006). *Algorithmic Architecture*, Oxford, Elsevier Architectural Press.
- Terzidis, K. (2009). Algorithms for Visual Design Using the Processing Language, John Wiley & Sons.
- Vaughan, J., & Ostwald, M.J. (2008). Approaching Euclidean Limits: A Fractal Analysis of the Architecture of Kazuyo Sejima. ANZASCA, 285-294.
- Vaughan, J., & Ostwald, M.J. (2009). Nature and Architecture: Revisiting the Fractal

# Design Studio

v:5 n:2 December 2023

Connection in Amasya and Sea Ranch, Performative Ecologies in the Built Environment: Sustainability Research Across Disciplines.

Vaughan, J., & Ostwald, M.J. (2010). Using Fractal Analysis to Compare the Characteristic Complexity of Nature and Architecture: Reexamining the Evidence, *Architectural Science Review*, 53(3), 323-332.

Wen, K.C., & Kao, Y.N. (2005). An Analytic Study of Architectural Design Style by Fractal Dimension Method, 22nd International Symposium on Automation and Robotics in Construction, 367-372.